PT Muara Sungai Landak

Pontianak Regency, West Kalimantan province



www.greenpeace.org

Location map of PT. Muara Sungai Landak



Source :

1. Concession boundary : MoFor (2014) Ministerial Decree SK 5984/Menhut-VI/BRPUK/2014, Ministry of Forestry, Indonesia, November 2014,

http://www.dephut.go.id/index.php/news/details/9671

2. Administratif boundary : Geospatial Infromation Agency (got from REDD Task Force)

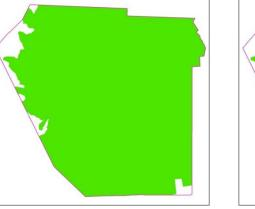


Landcover change 2013 - 2017

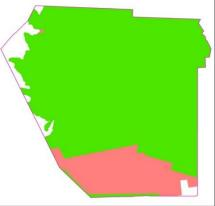
Boundary of PT. MSL, total concession area is 13114.22 ha

- Forest
- Deforestation

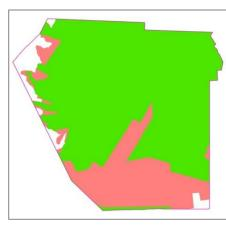
The complete concession is located on peat soils



2013



2015



2016



Forest cover area from 2013 - 2017

Forest Cover	Hectare (ha)	percentage from total area concession (%)
2013	12,550.59	95.70
2015	10,566.82	80.58
2016	10,142.35	77.34
2017	9,748.07	74.33

Deforestation area from 2013 - 2017

Deforestation	Hectare (ha)	percentage from total area concession (%)
2013 - 2015	1,983.50	15.12
2015 - 2016	427.12	3.26
2016 - 2017	541.59	4.13

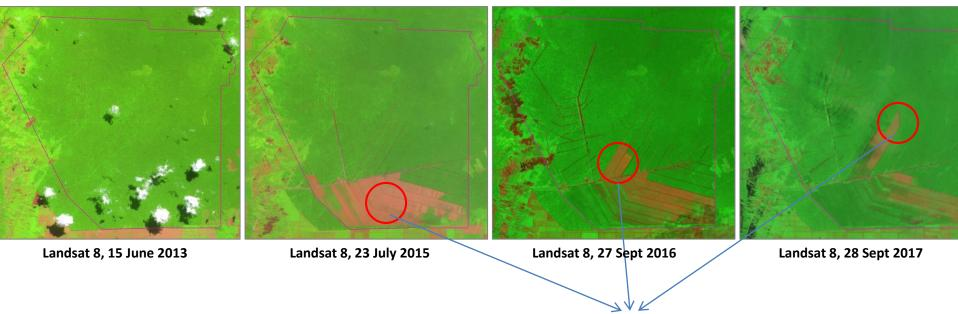
Calculation of area is using projection system from Ministrial of Environmental and Forestry : World Mercator, with modifying central meridian 116 and standard paralel -2

Source :

- 1. Forest cover 2013 : Ministrial of Forestry 2013, downloaded from http://nfms.dephut.go.id/ArcGIS/rest/services
- 2. Forest cover 2015 : Ministrial of Forestry 2015, downloaded from http://webgis.dephut.go.id/ArcGIS/rest/services/Penutupan_Lahan_2015/MapServer,
- 3. Forest cover 2016 : Ministrial of Environmental and Forestry 2016, Download from http://geoportal.menlhk.go.id/arcgis/rest/services
- 4. Forest cover 2017 : Ministrial of Environmental and Forestry 2017, Download from http://geoportal.menlhk.go.id/arcgis/rest/services

Landsat imagery of PT. Muara Sungai Landak

Boundary of PT. MSL



Indicating large scale deforestation for plantation preparation



Source :

Landsat 8 imagery, downloaded from https://glovis.usgs.gov/app?fullscreen=0